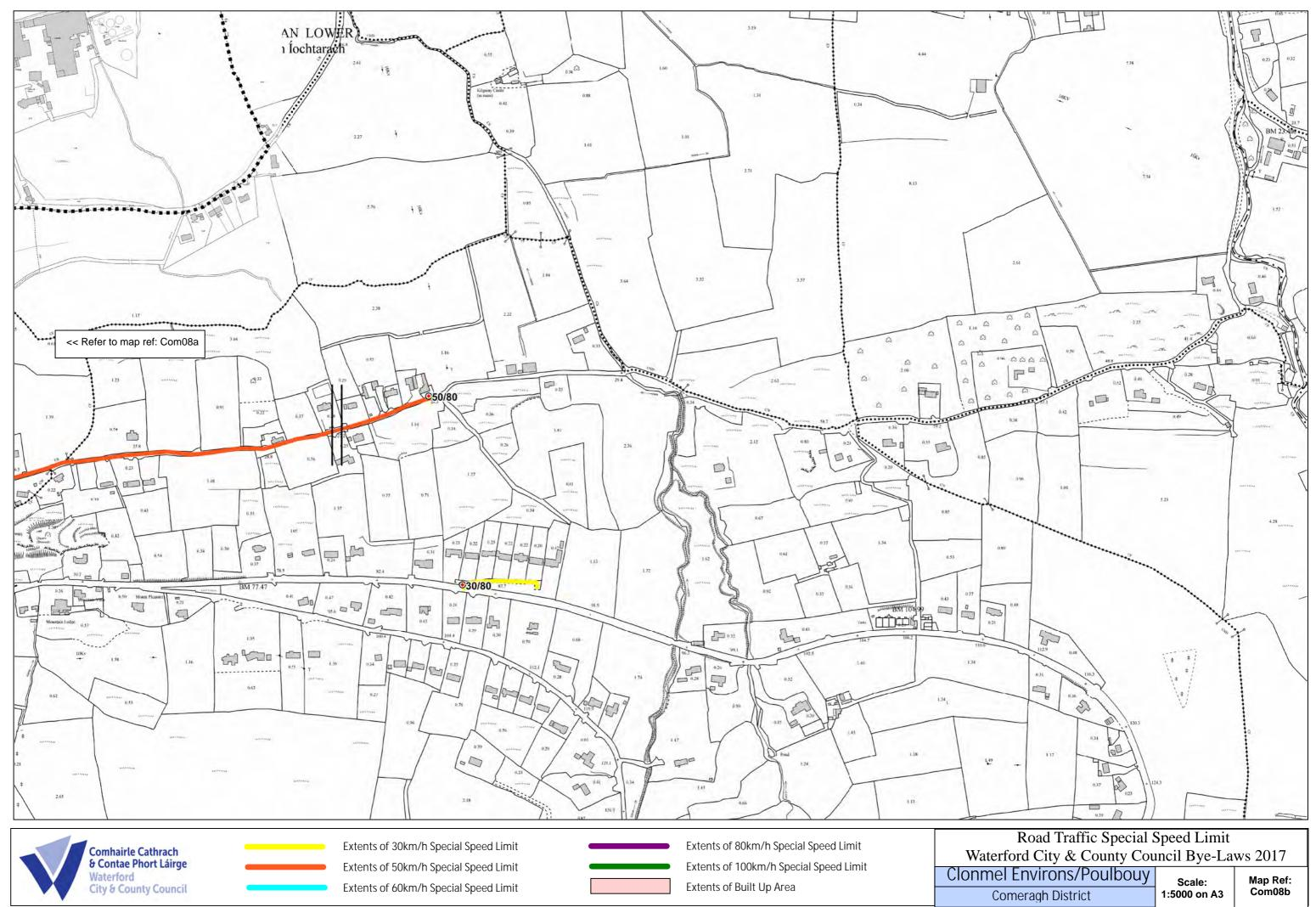
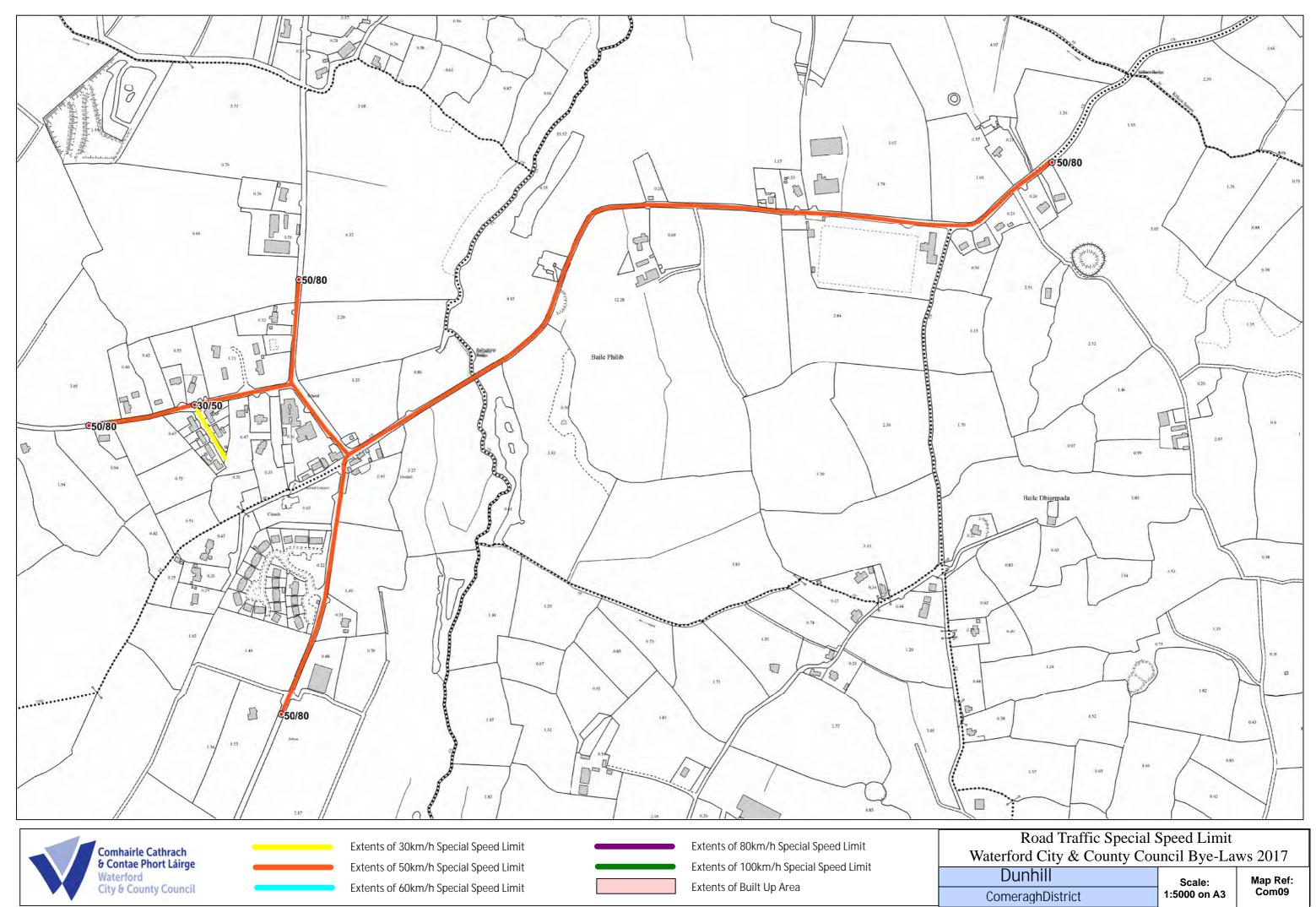
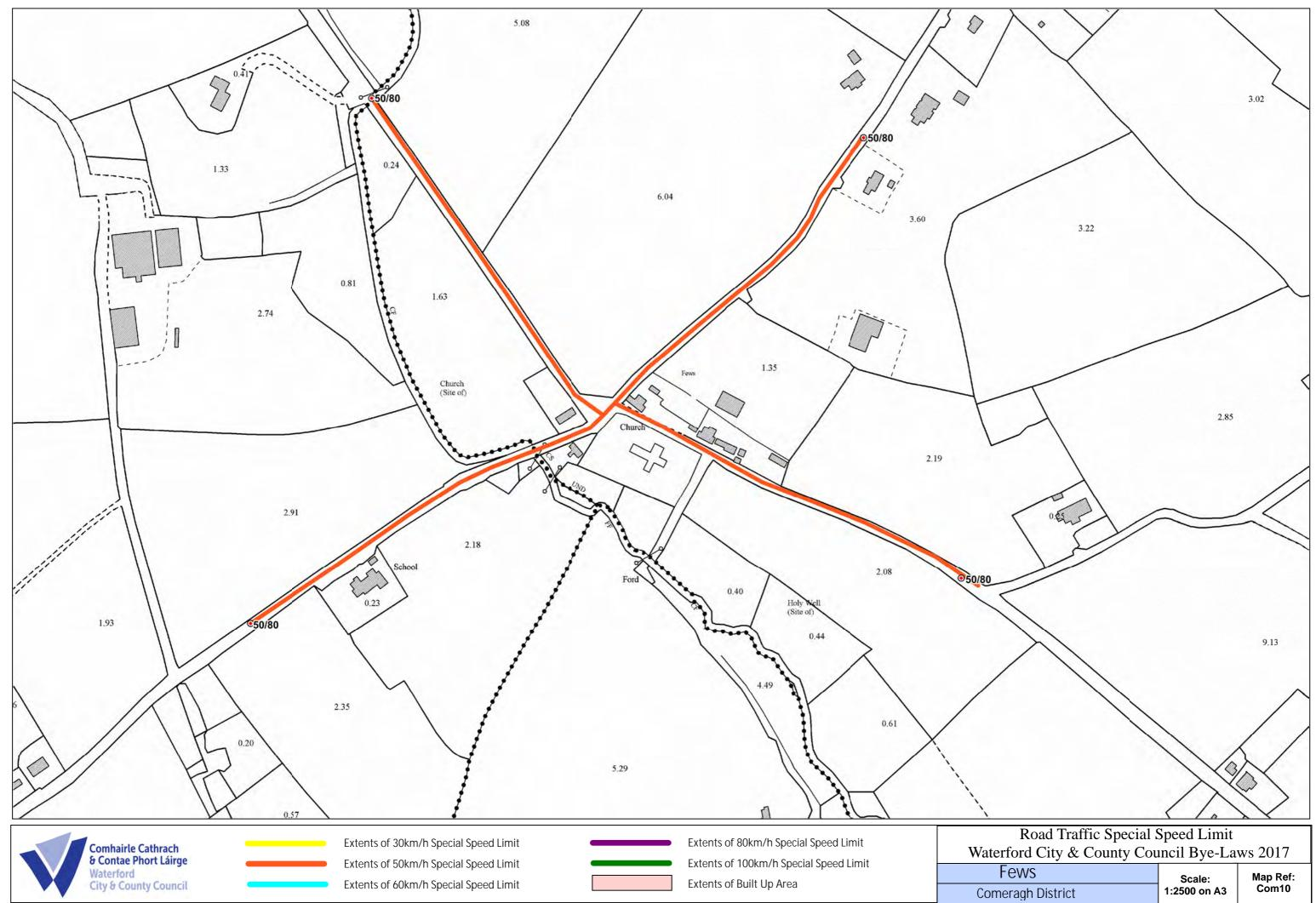


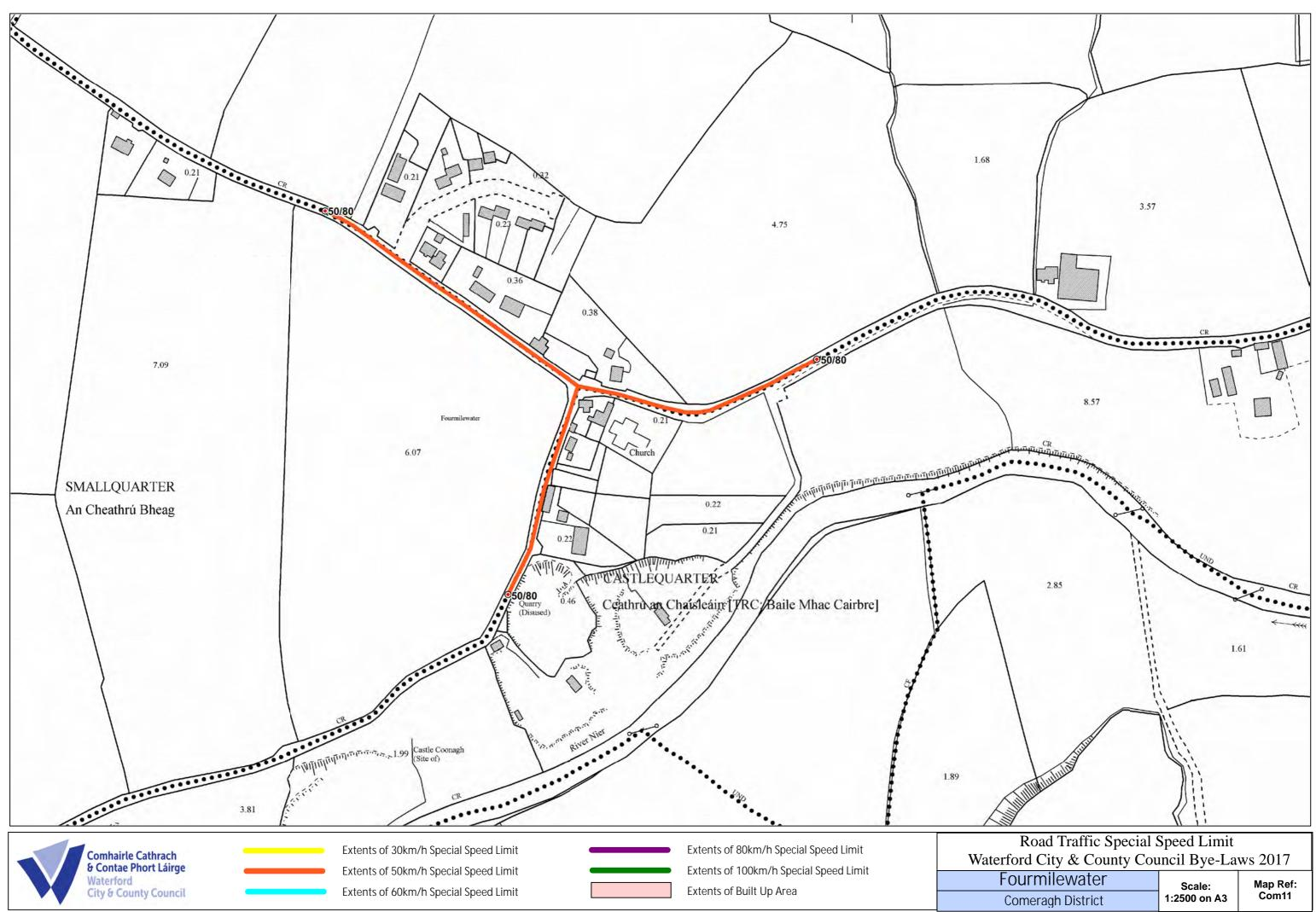
Includes Ordnanace Survey data reproduced under OSI Licence number 2015/18/CCMA/WaterfordCity&CountyCouncil. Unauthorised reproduction infringes Ordance survey Ireland and Government of Ireland copyright © Ordnance Survey Ireland

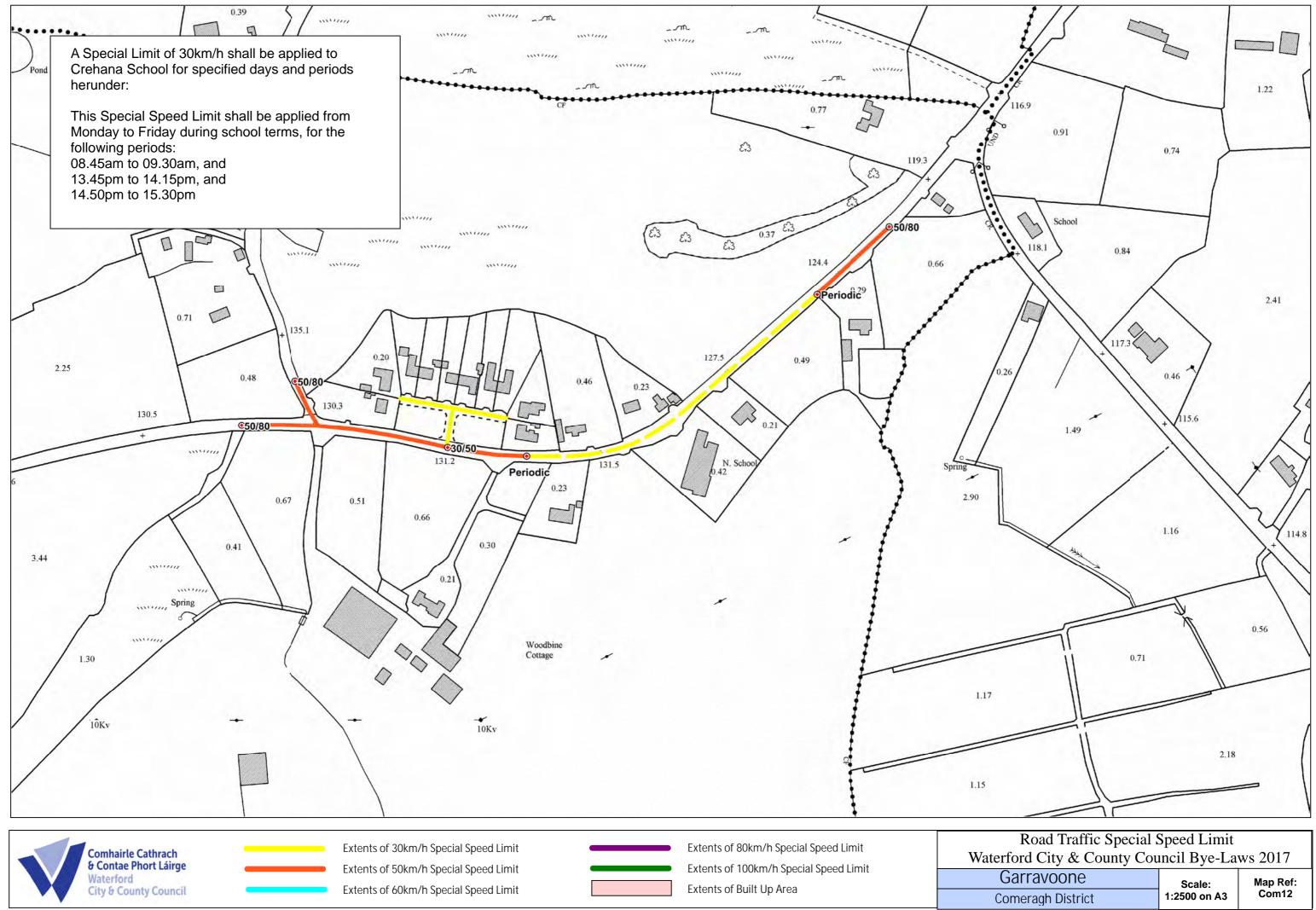


File location: http://intranet/roads&transport/traffic/SpeedLimitRDSTM11/Speedlimitsreview2015/Byelaws2017

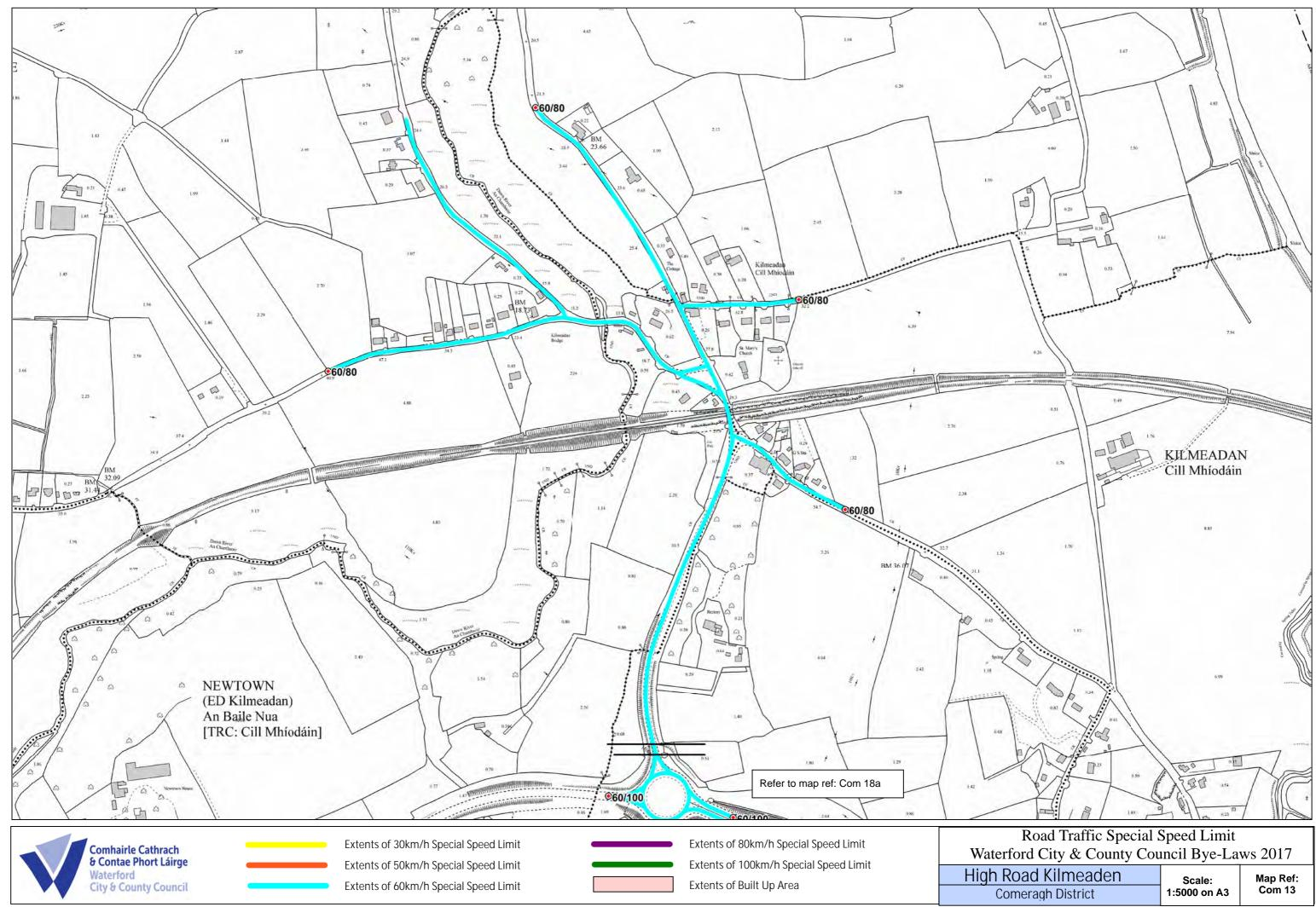


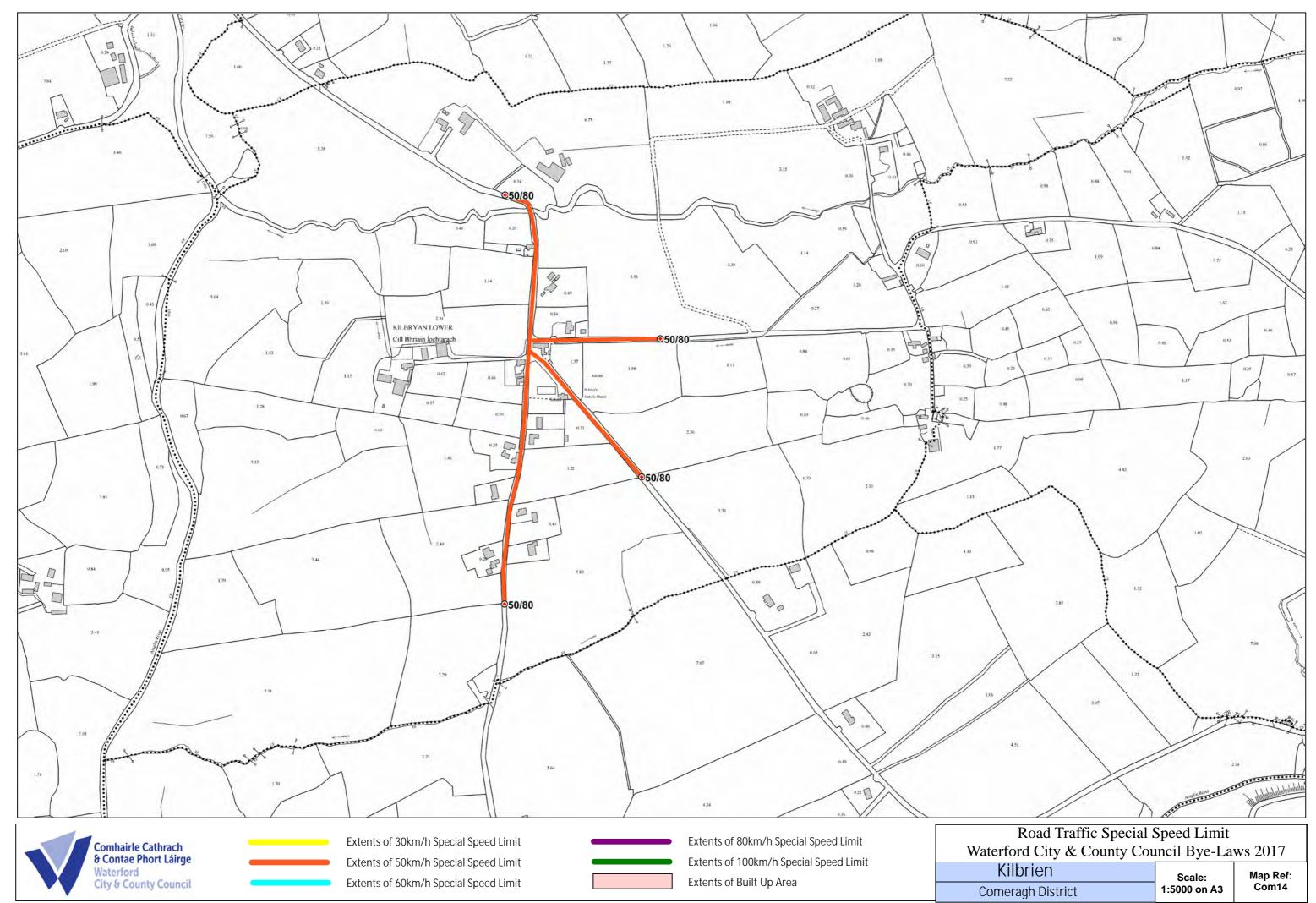


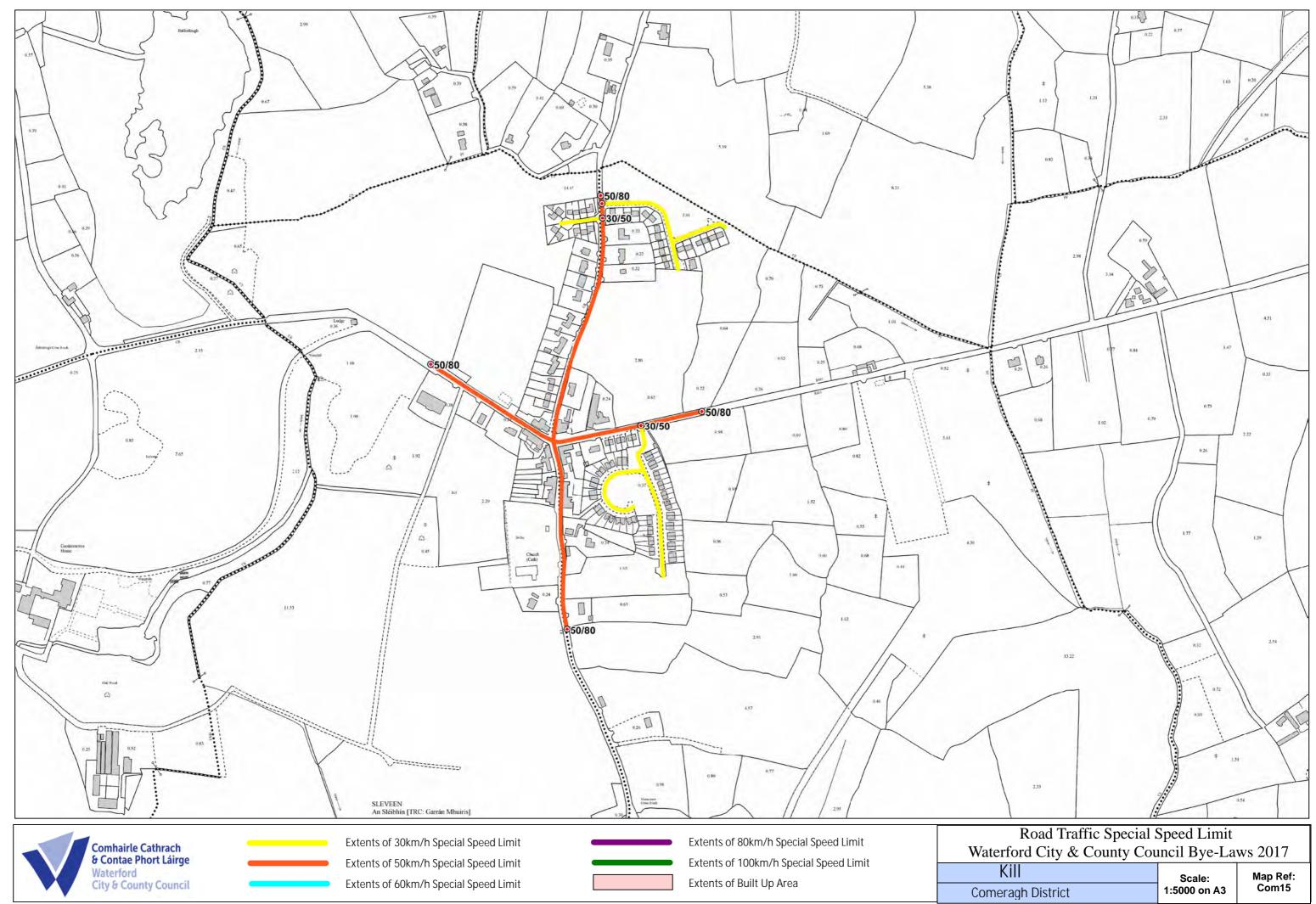


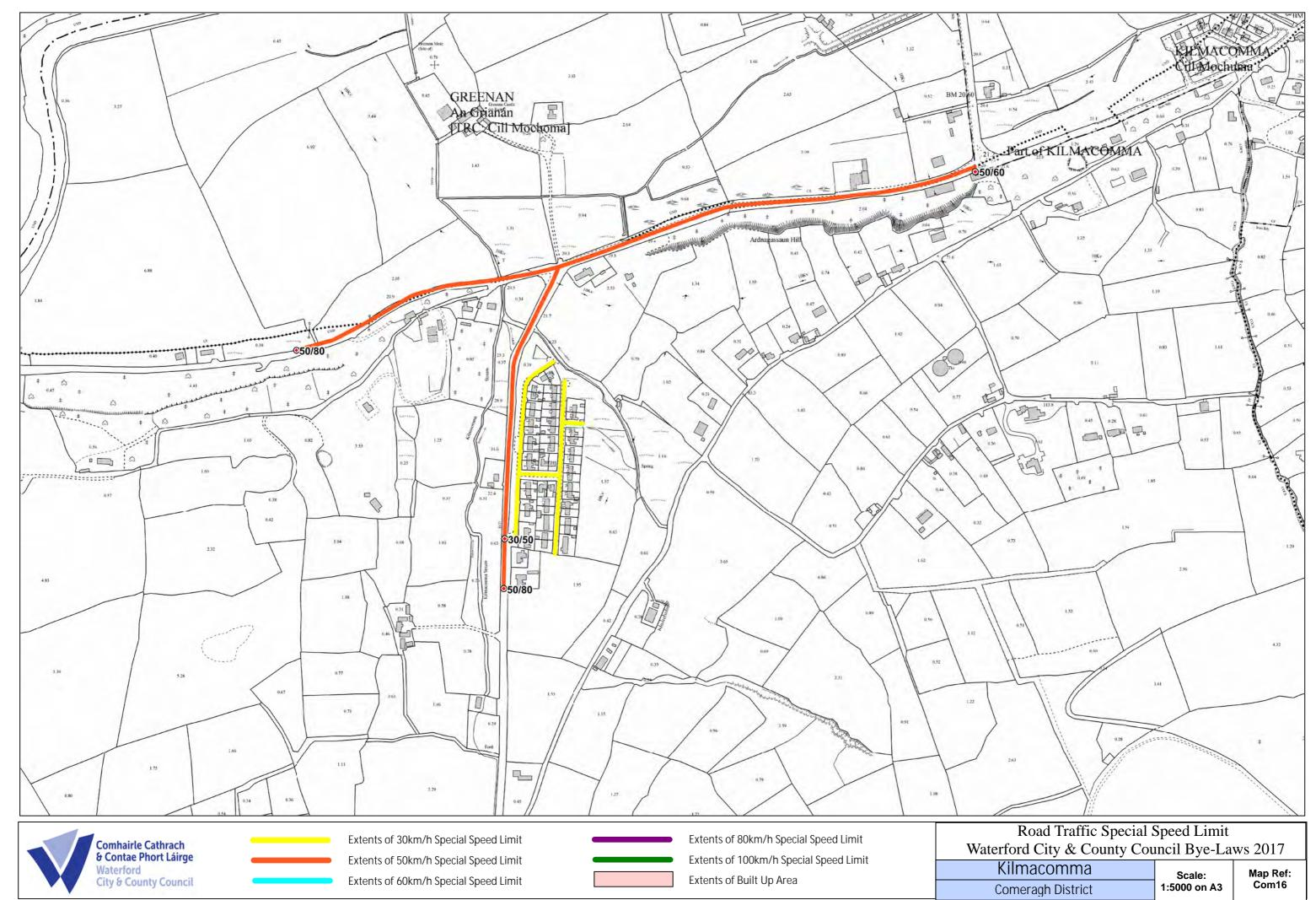


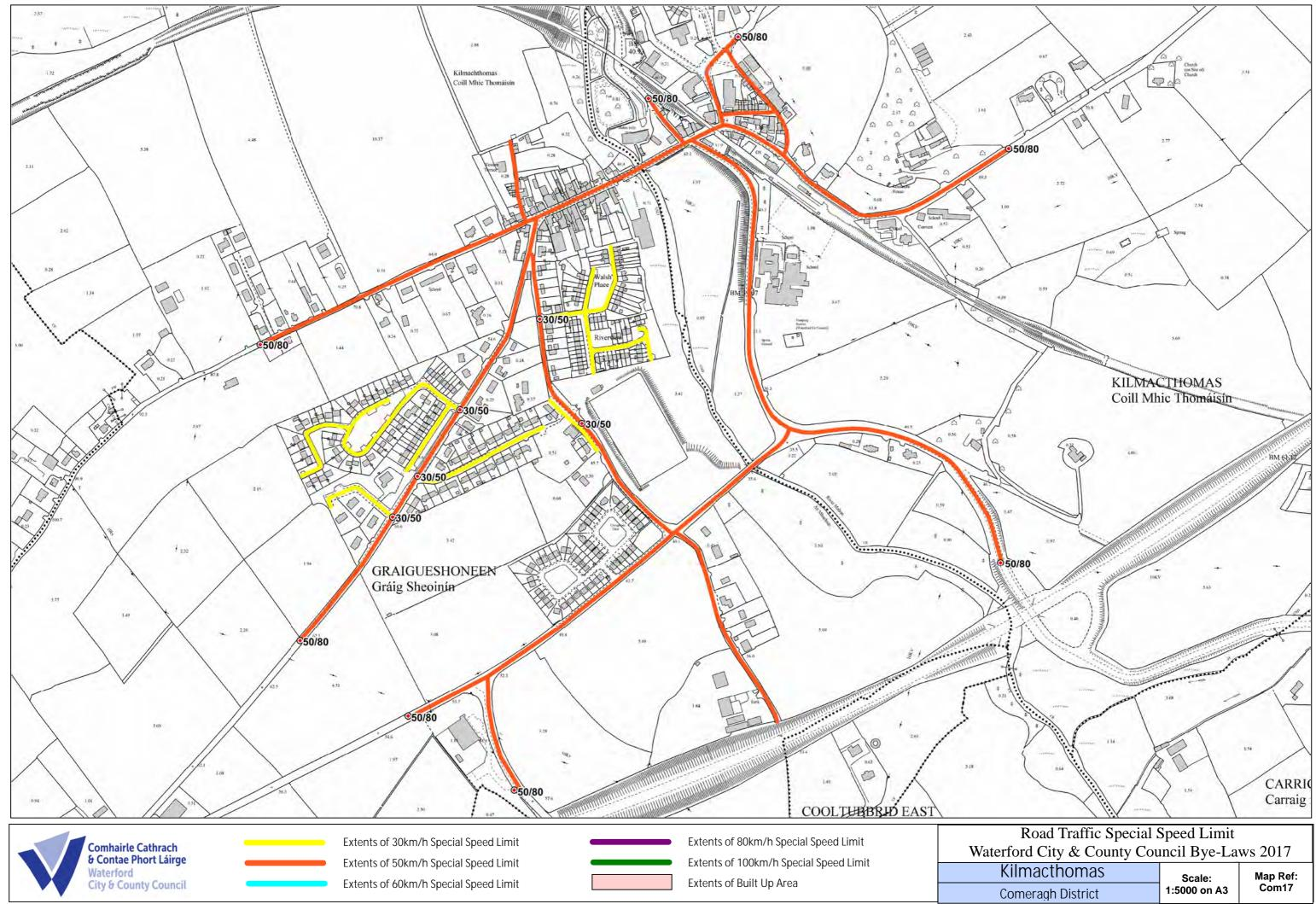
File location: http://intranet/roads&transport/traffic/SpeedLimitRDSTM11/Speedlimitsreview2015/Byelaws2017

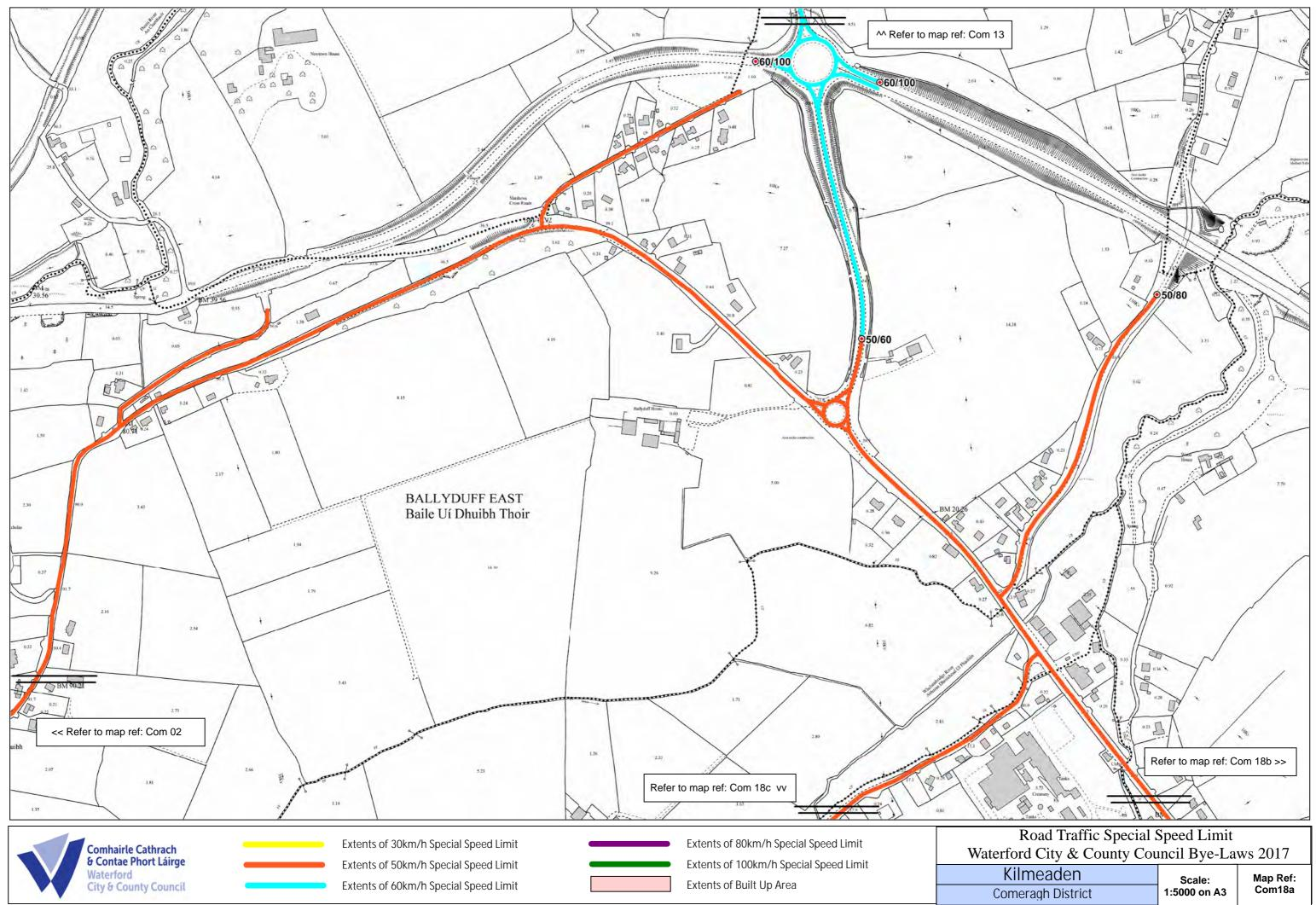


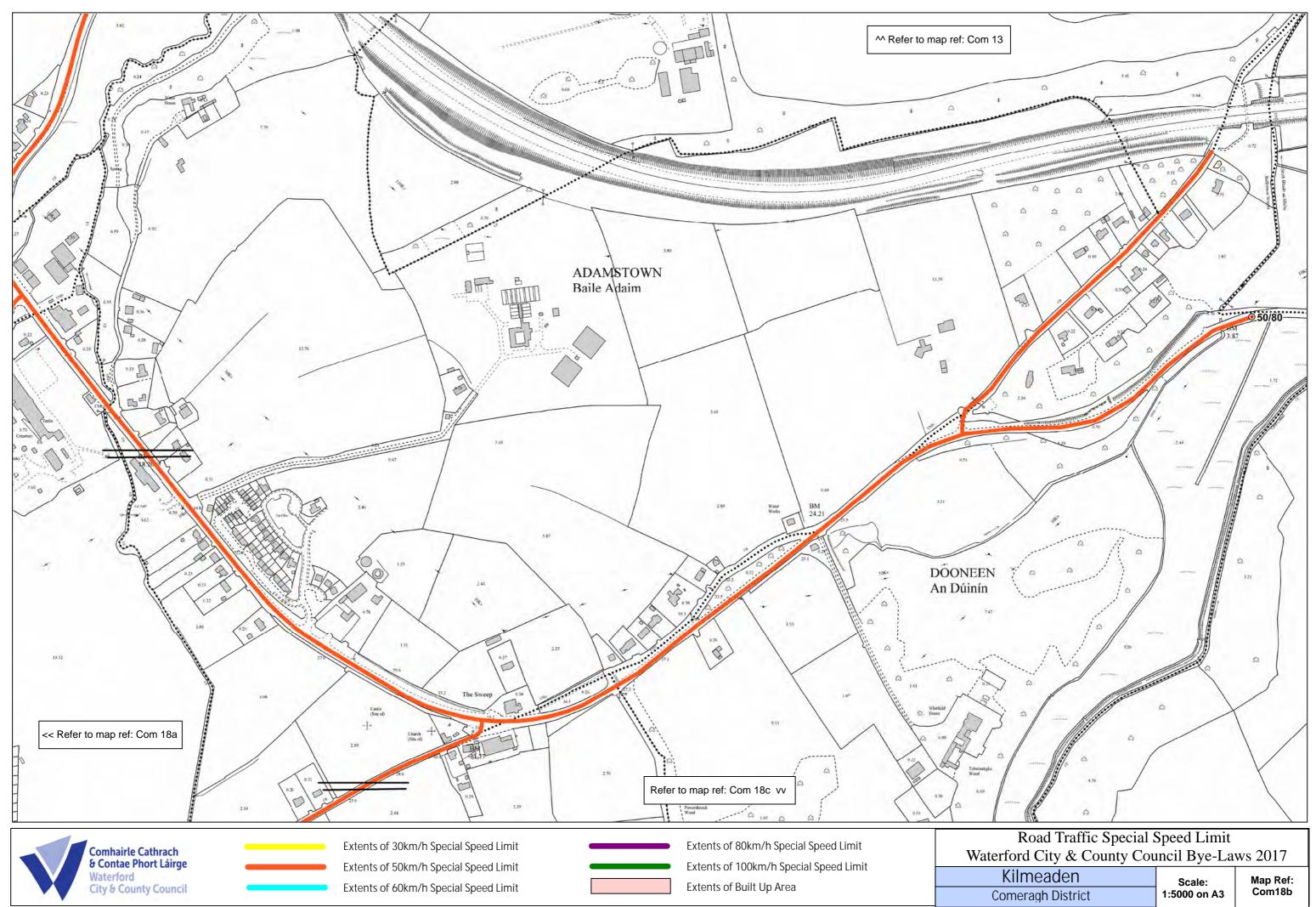


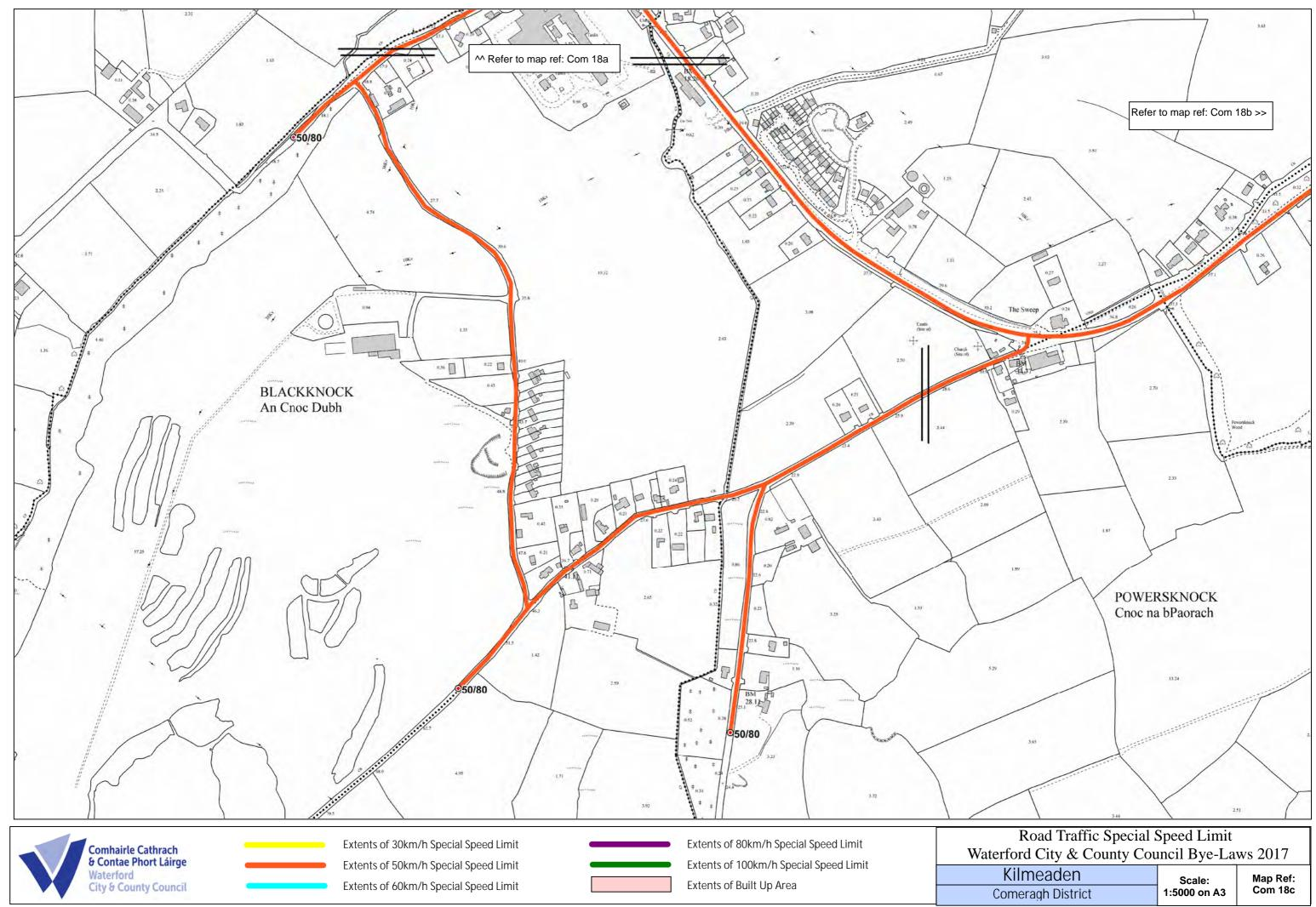


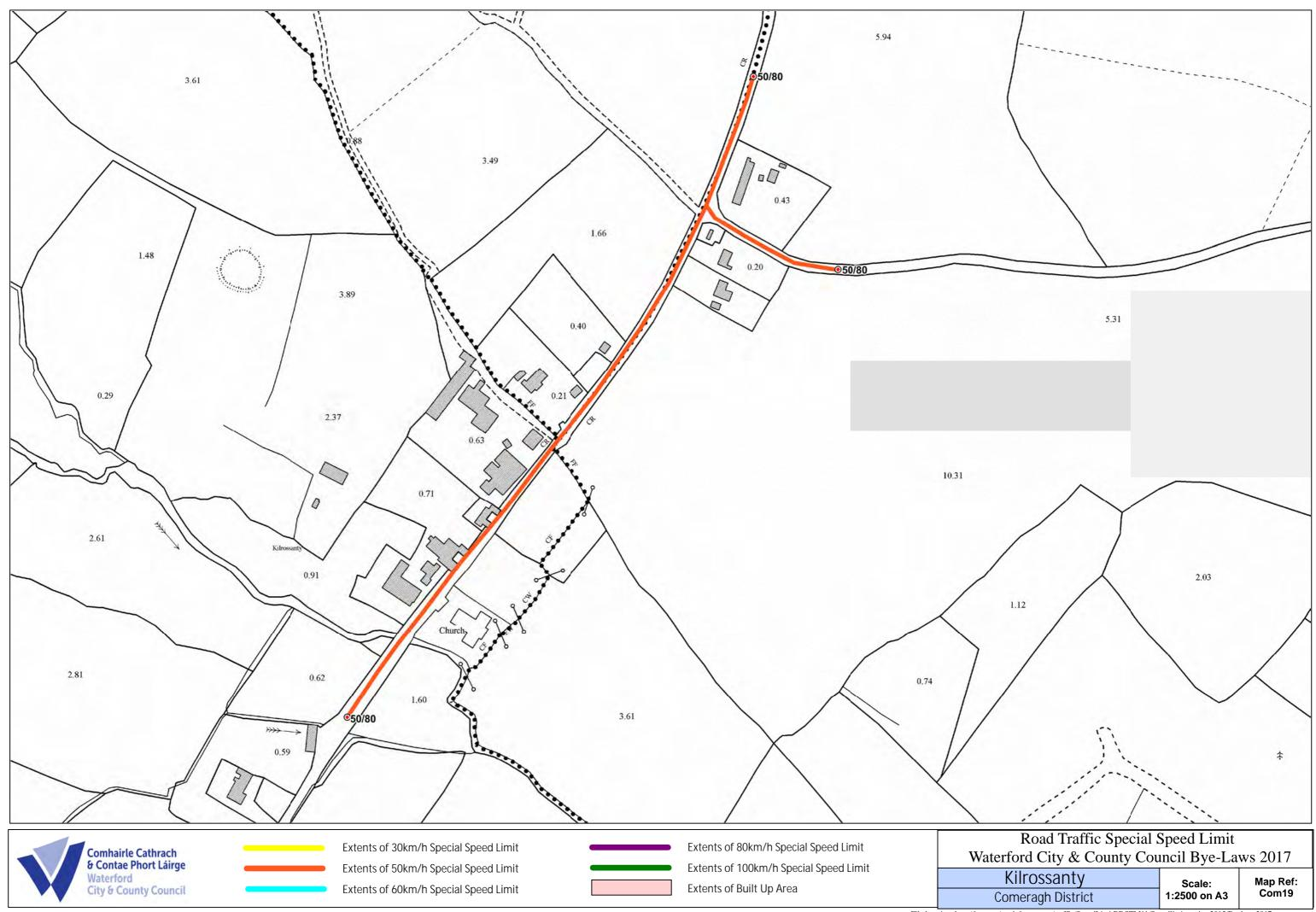




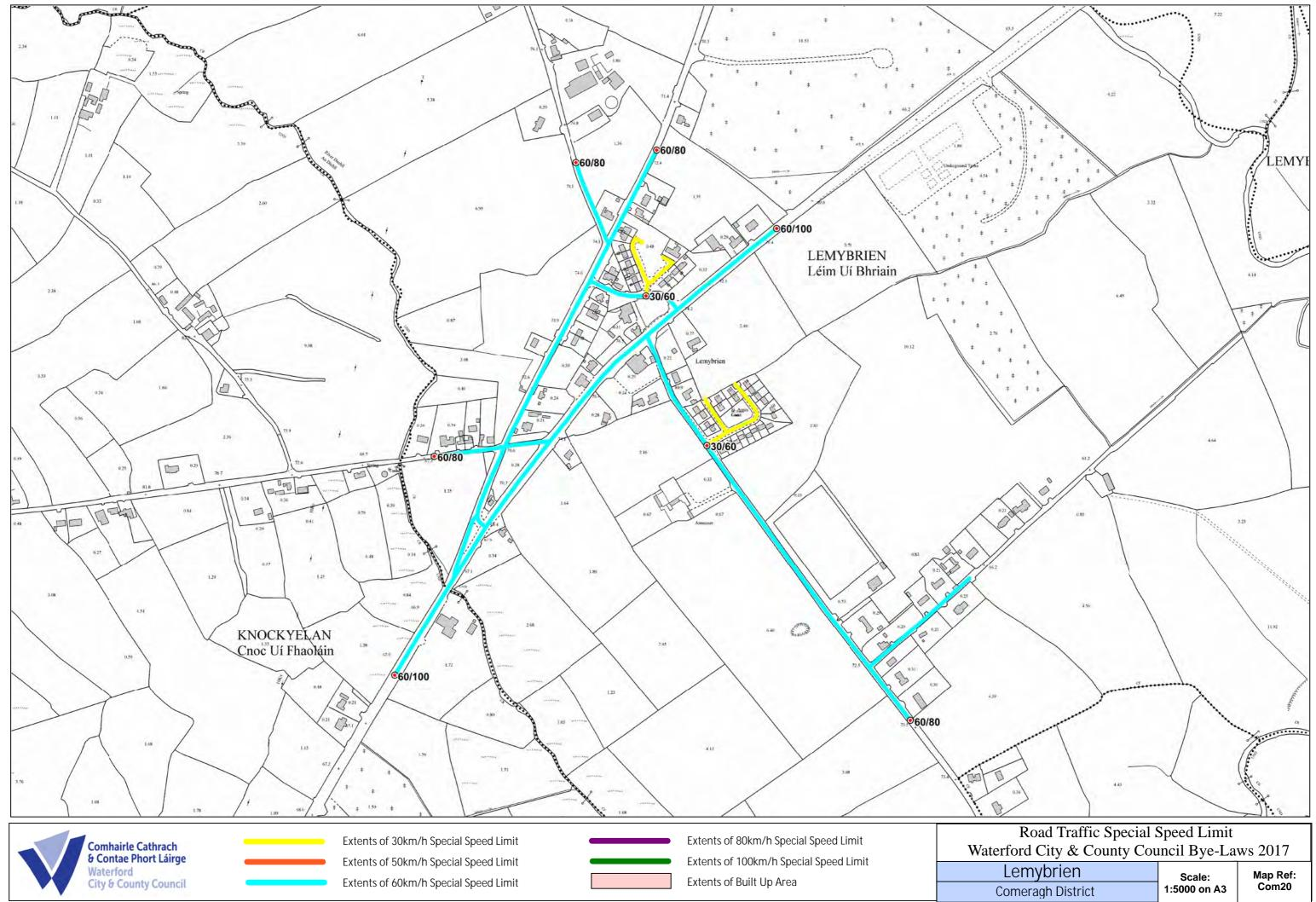


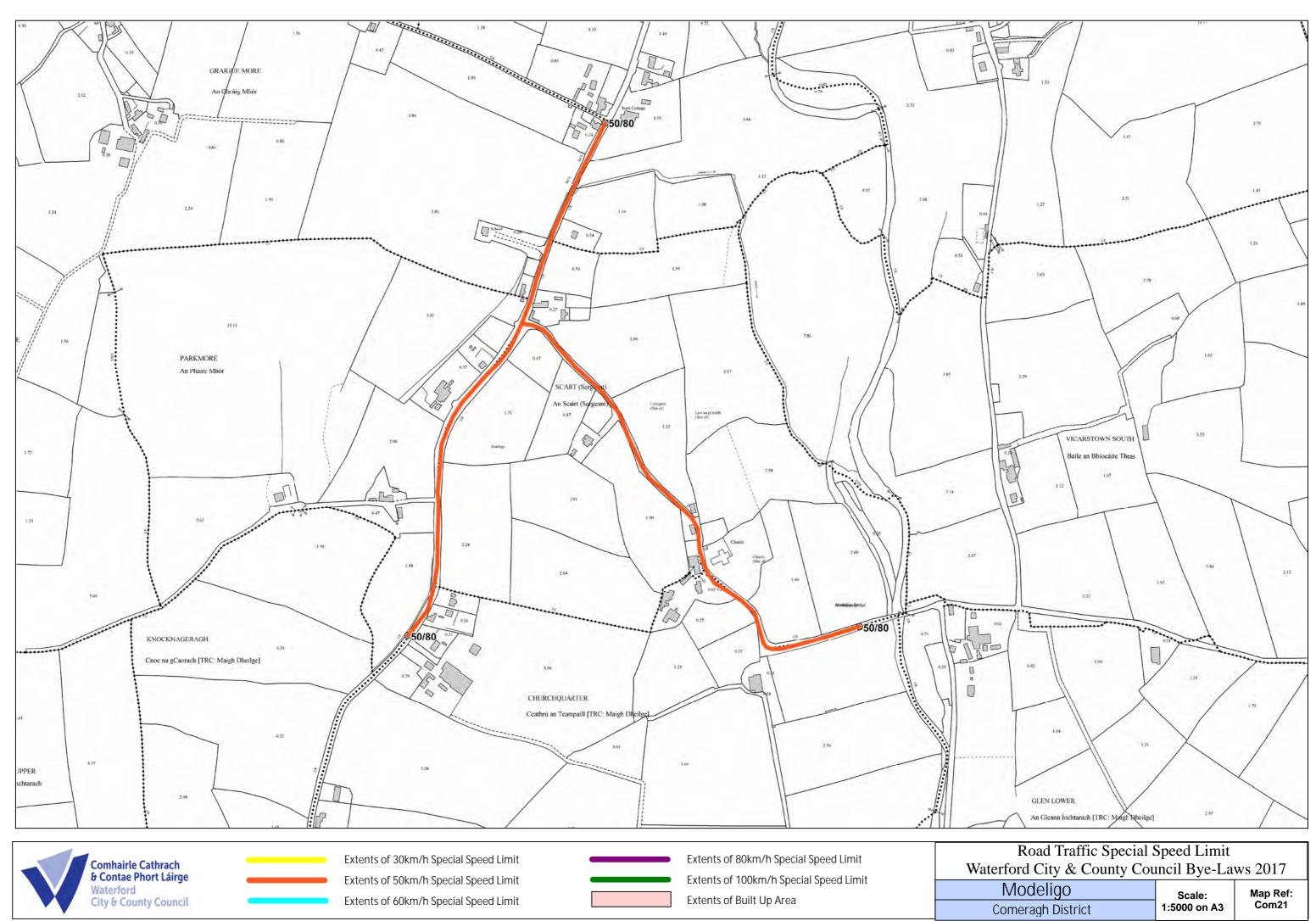


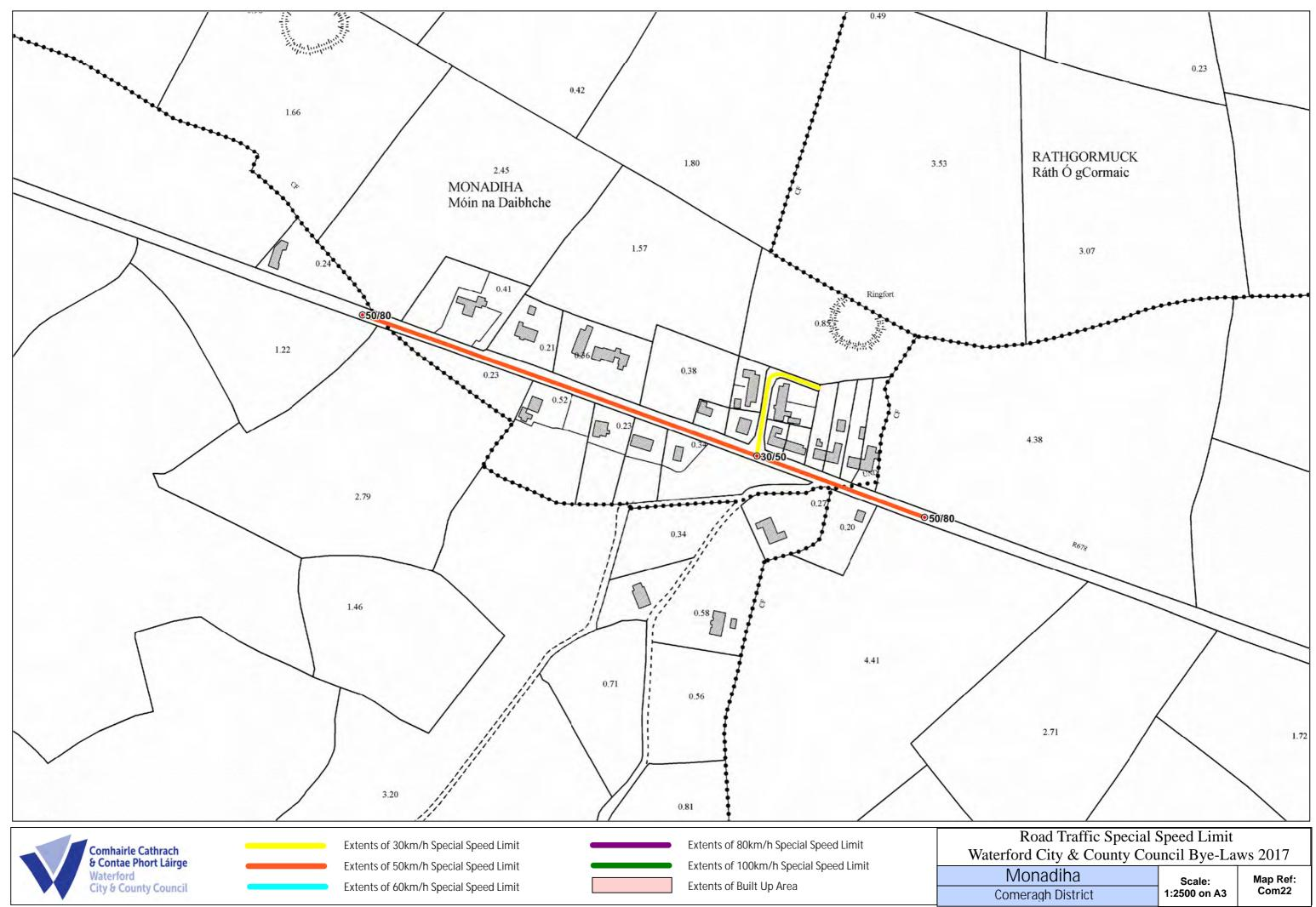




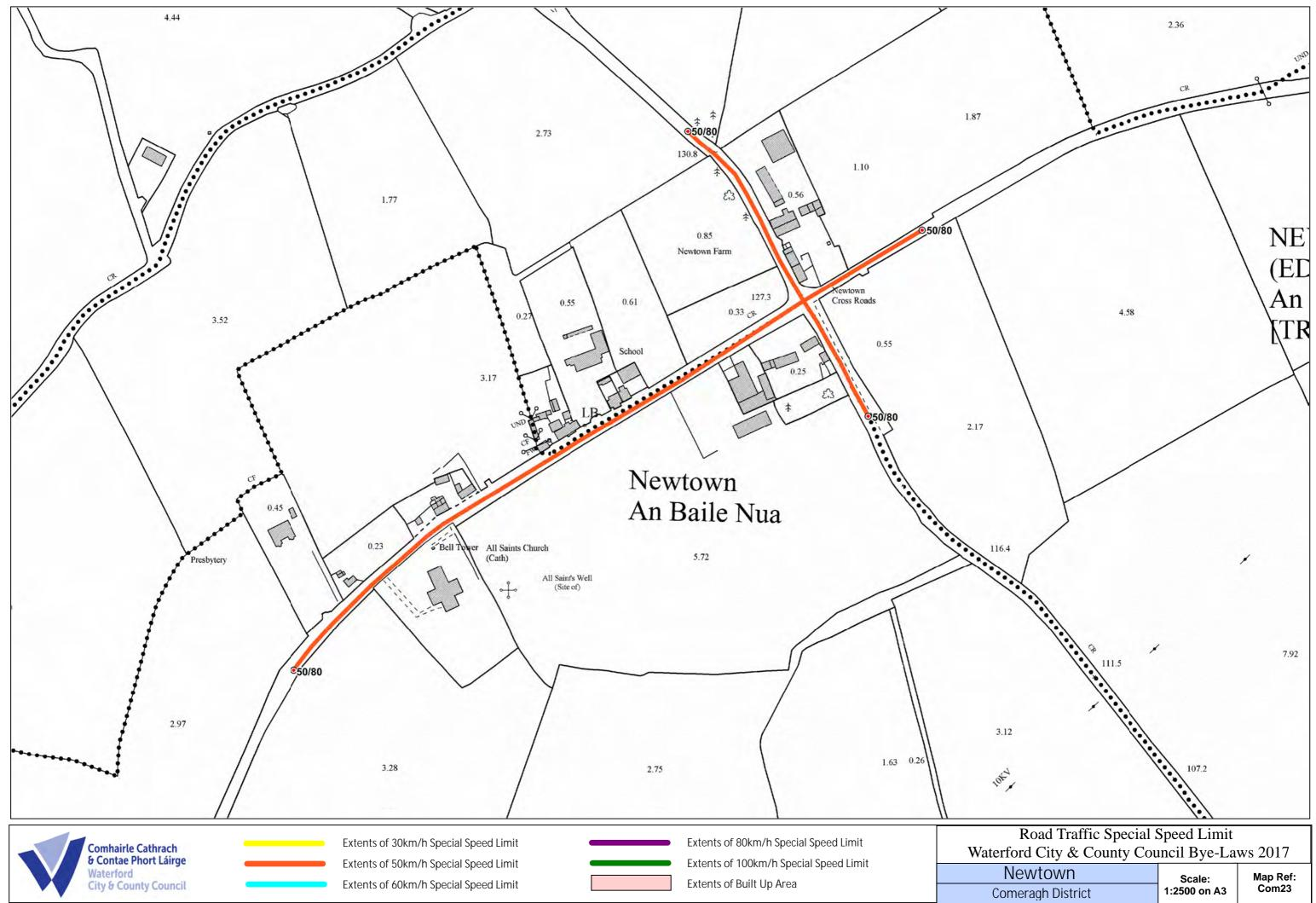
File location: http://intranet/roads&transport/traffic/SpeedLimitRDSTM11/Speedlimitsreview2015/Byelaws2017

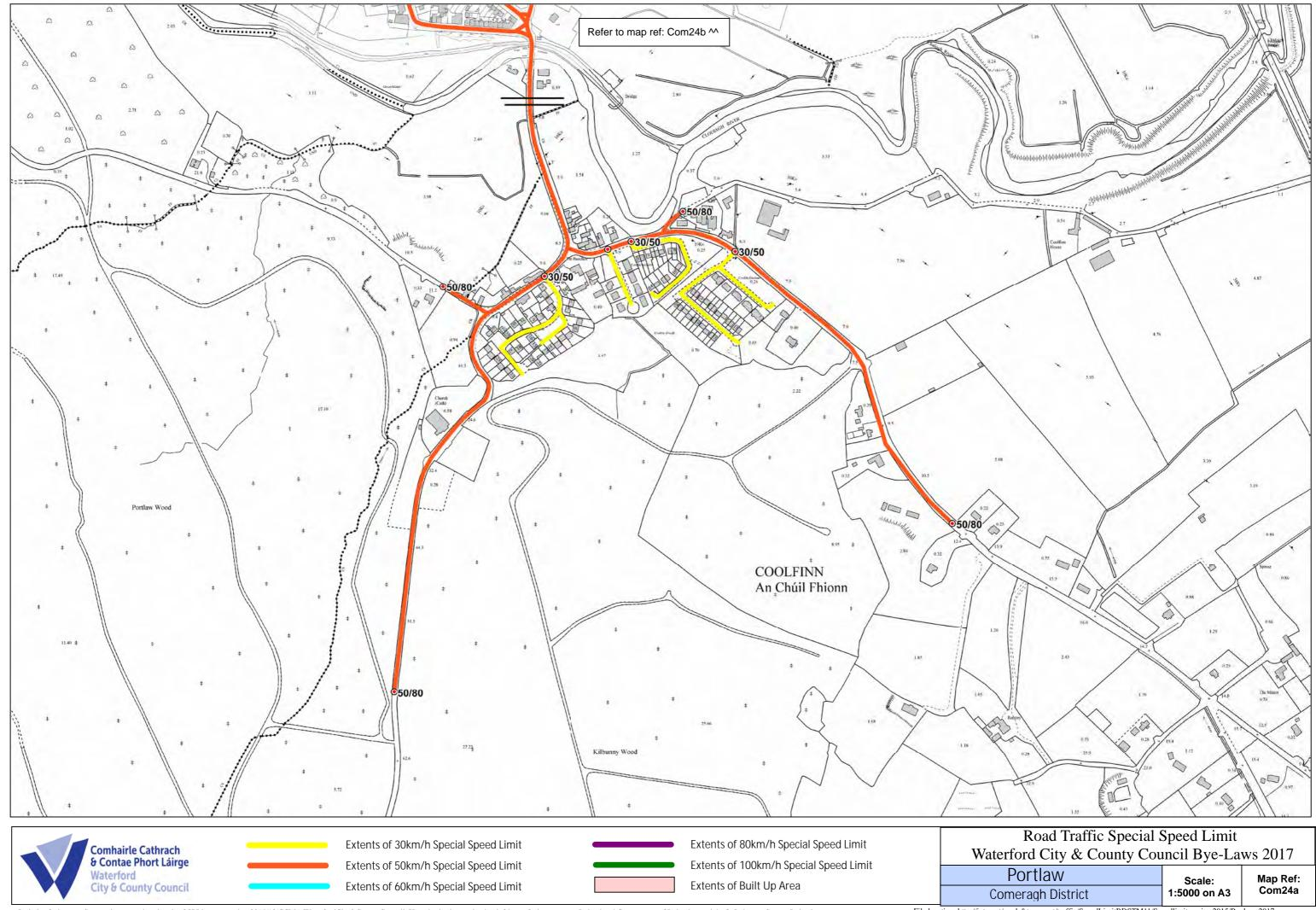






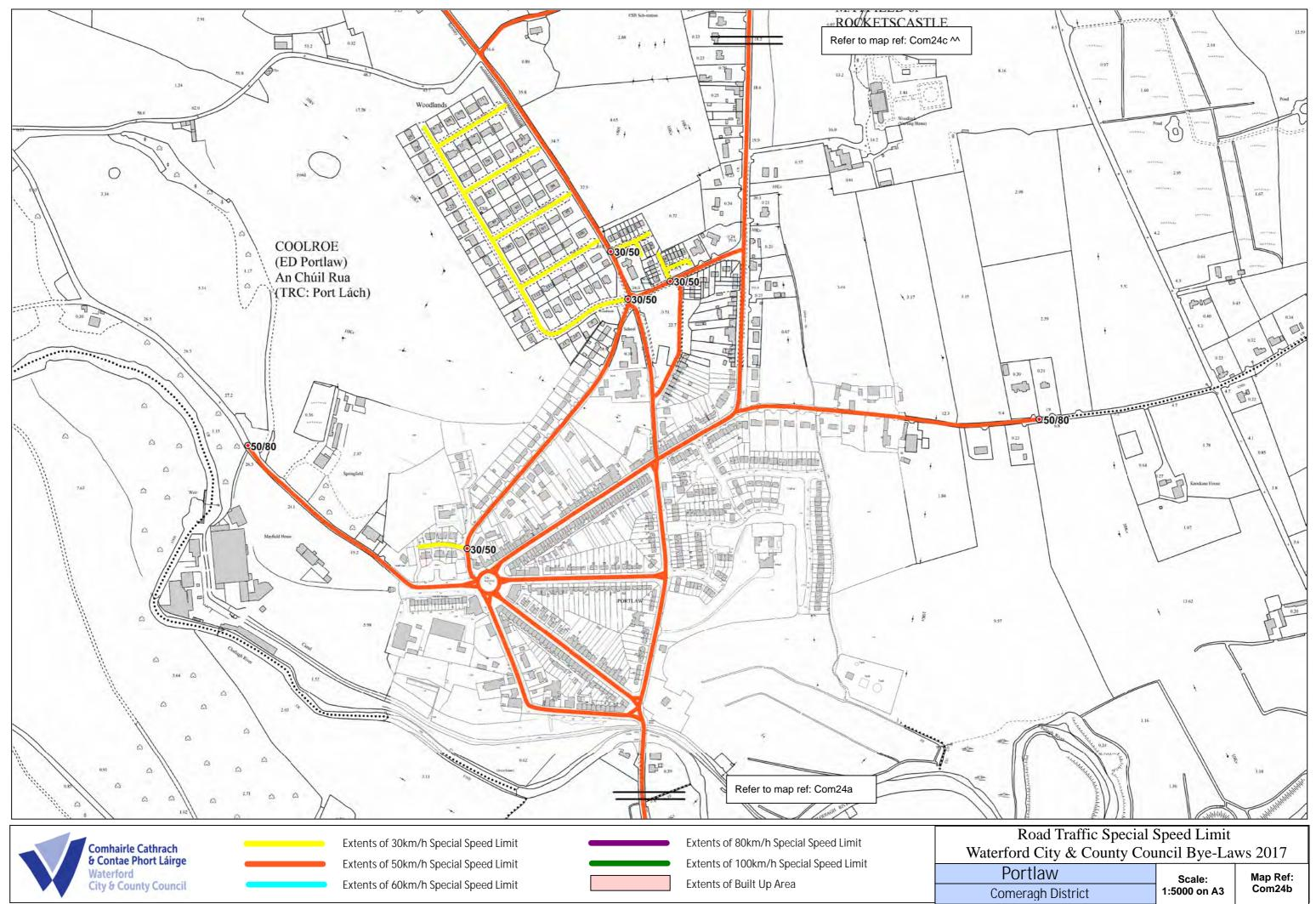
Includes Ordnanace Survey data reproduced under OSI Licence number 2015/18/CCMA/WaterfordCity&CountyCouncil. Unauthorised reproduction infringes Ordance survey Ireland and Government of Ireland copyright © Ordnance Survey Ireland

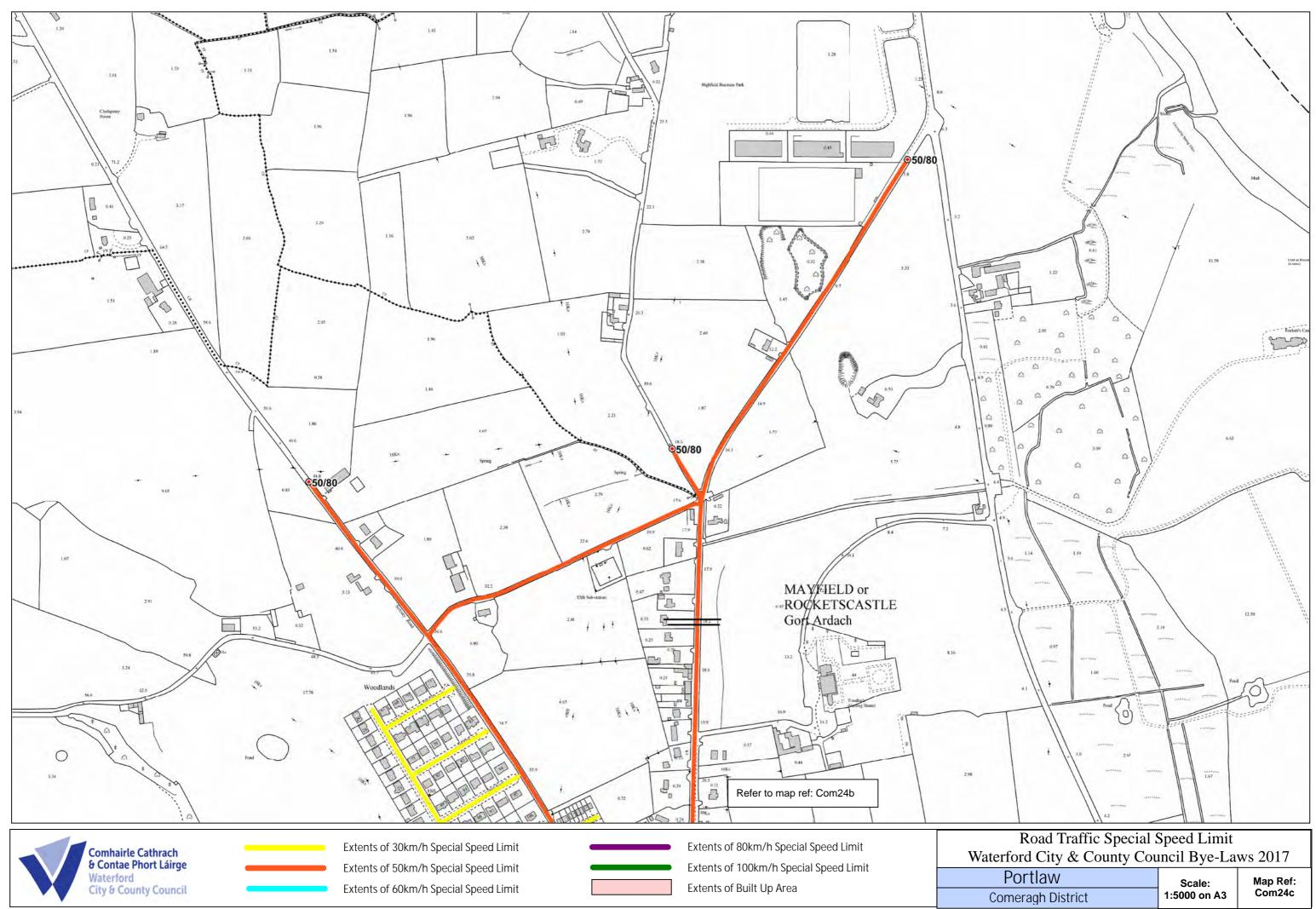


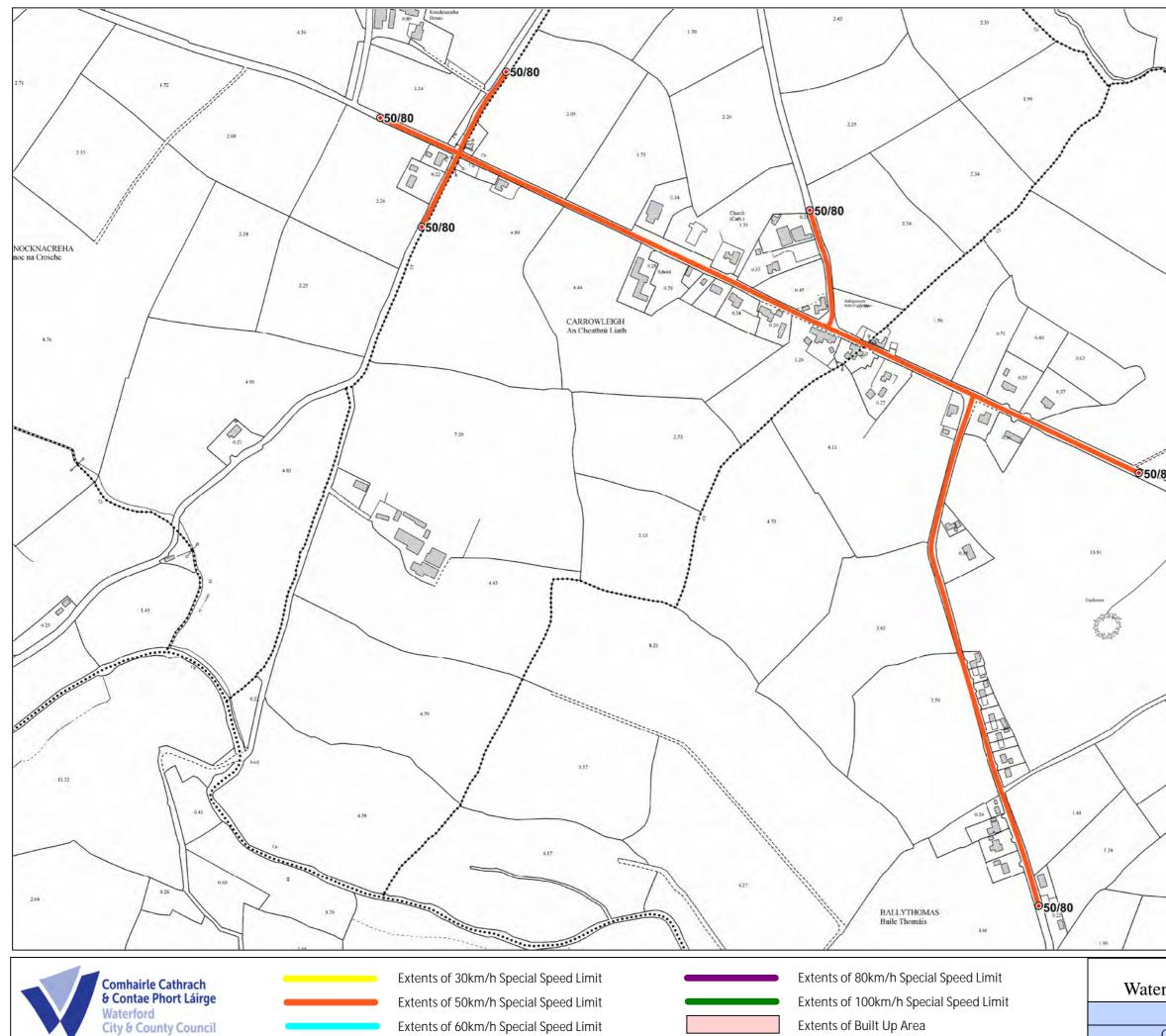


File location: http://intranet/i

meragh District	1:5000 on A3	Com24a
roads&transport/traffic/SpeedLimitRDSTM11/Sp	eedlimitsreview2015/By	-laws2017







255			
	0.94		
A contraction	\backslash		
2.17	Y	$\backslash \Diamond$	
Second (/	~	
	/		
5.54		3,40	
* *		340	
	\backslash		
	× 1	52	
\checkmark /•	14	\wedge	
	J for		
9.69	0.82		
	1 des	7	
/		1	
	R	0.70	
and the second se	1.86	2/	
and the second se	1		
.». /80	j.	1.58	
	<i>II</i>	i j	
	Il.	- 1	
	TIL	[] _ 1 0.58	
		L.	
	-P	8 1.00	
		-	
		1	
K	0.80	P	
	T	0.39	
F V	0.99	AL	
1.52	M		
1.08		FI	
091	0.45		
0.79	1		
	0.96	T	
1.58	1/		
1.05	Y		
	153	(Contraction of the second se	
164	/ /	X.	
	K	1.15	
Road Traffic Special Speed Limit			
erford City & County Council Bye-Laws 2017			
Rathgormuck	Scale:	Map Ref:	
Comeragh District	Scale: 1:5000 on A3	Com25	

